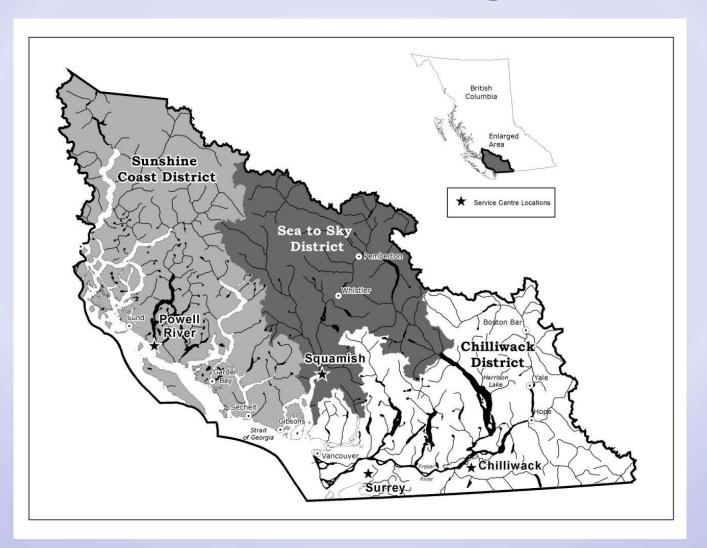






South Coast Region







Sea-to-Sky LRMP

LRMP Land Use Zones

23

Cultural Management Areas



Front Country Area

Floodplain and Riparian Areas

LRMP Protected Areas



Cultural Places



Conservancies



Cultural Wildland



Recreation Wildland



Tourism Wildland



Wildlife Wildland



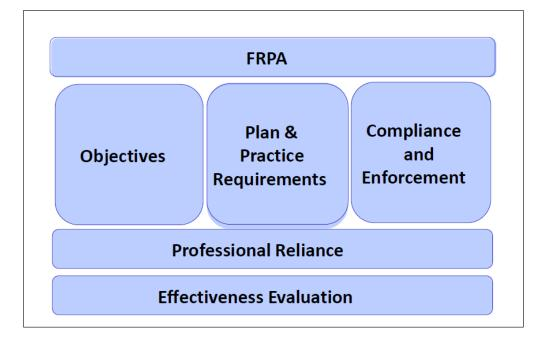


Programs & Industry Sectors



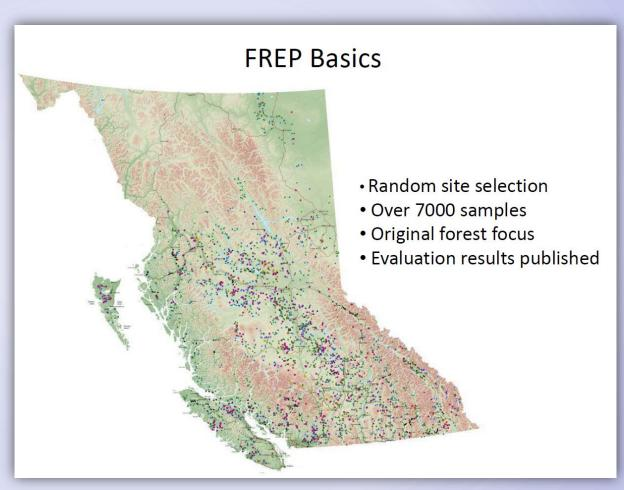
Forest and Range Evaluation Program (FREP)

Forest and Range Practices Act:
A results-based, professional reliance model





- Districts conduct 20-30 samples per year
- Values assessed include:
 - Riparian
 - Water Quality
 - Stand-level Biodiversity
 - Soils
 - Visual Quality
 - Cultural Heritage
 - Stand Development
 - Wildlife













Commercial Recreation

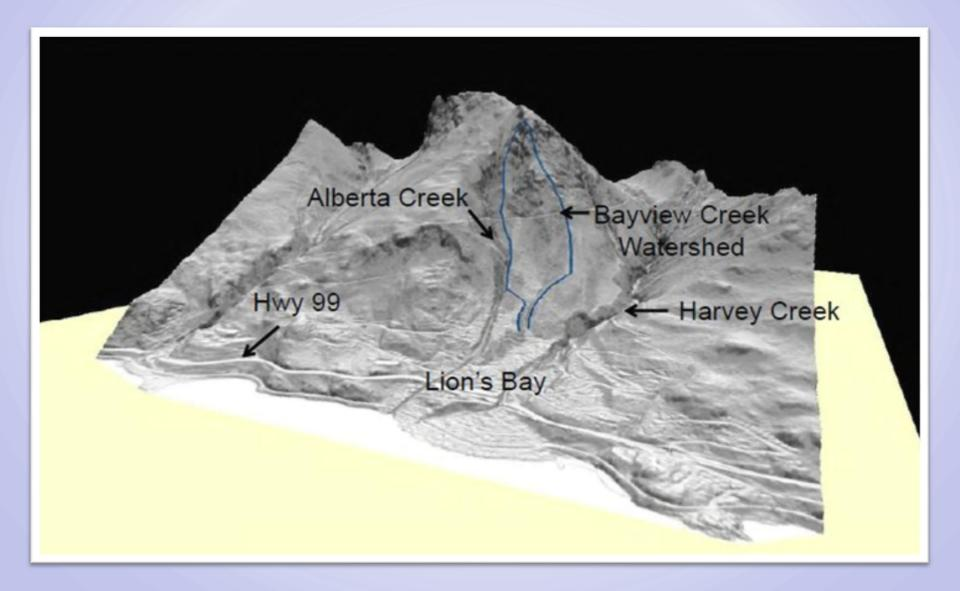


Public Safety: Wildfires, Landslides and Flooding Risks












Research

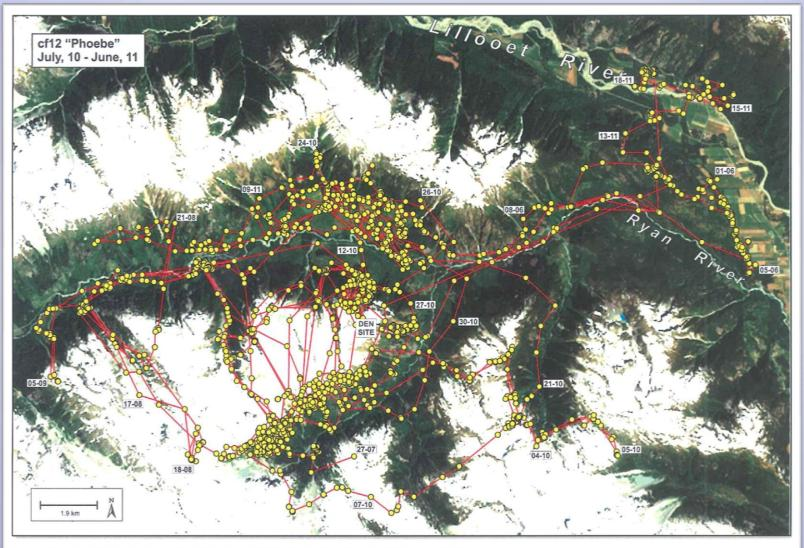













 $Figure\ 26.\ Known\ movement\ by\ grizzly\ bear\ CF12\ ("Phoebe")\ during\ July\ 2010-June\ 2011.$

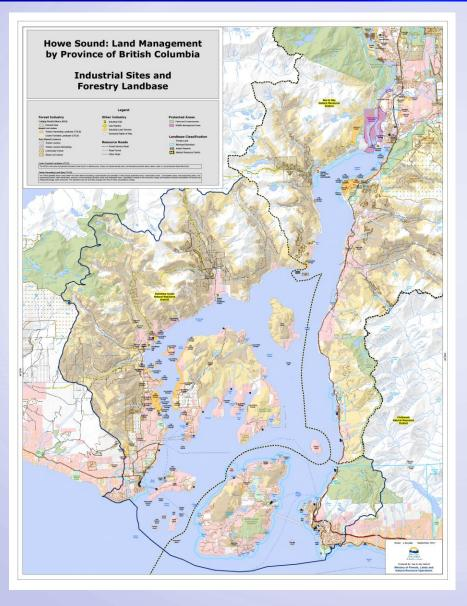






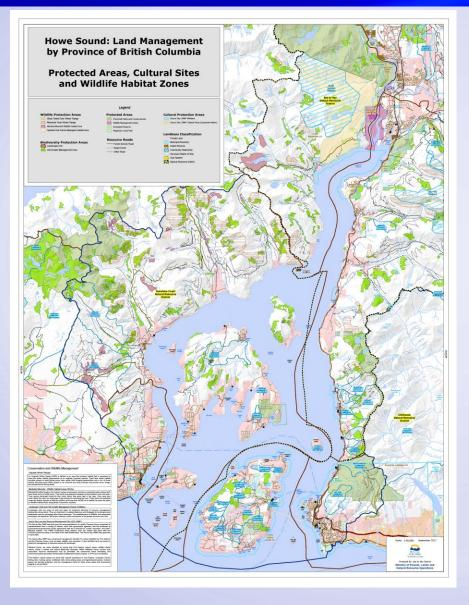






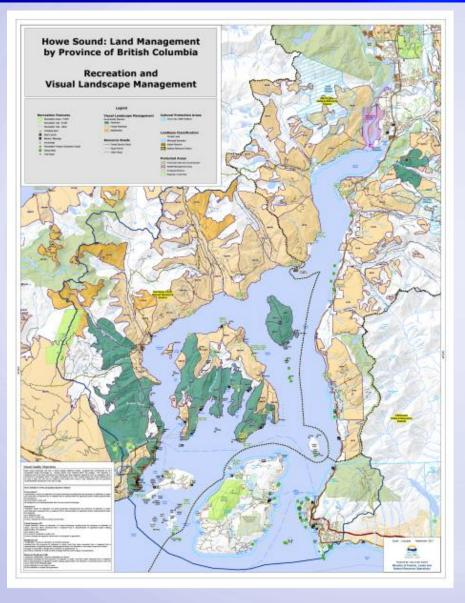
Howe Sound Land
Management:
Industrial Sites
and Forestry
Landbase





Howe Sound Land
Management:
Protected Areas,
Cultural Sites and
Wildlife Habitat
Zones





Howe Sound Land
Management:
Recreation and
Visual Landscape
Management

For Questions or Additional Information...

Sea to Sky: Dave.Southam@gov.bc.ca

Sunshine Coast: Derek.Lefler@gov.bc.ca

Chilliwack
Mike.Peters@gov.bc.ca