

# Natural Asset Management at a Watershed Scale


- WATERSHED STUDY PROJECT-SOURCE TO SEA
- AQUIFER PROTECTION
- CLIMATE ADAPTATION THROUGH NATURAL ASSETS

April 21 , 2023 Michelle Lewis Natural Asset Technician



#### Source to Sea- Objectives

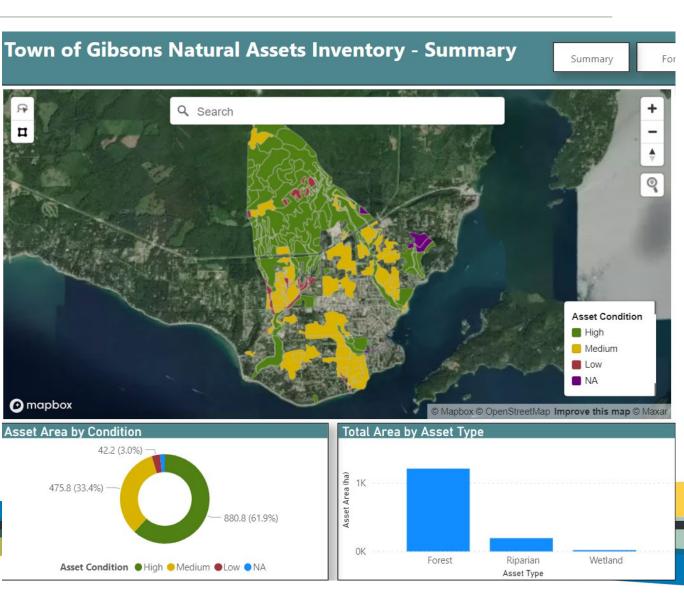
- ROLES OF NATURAL ASSETS
- POSSIBLE FUTURE ROLES OF
  NATURAL ASSETS
- QUANTIFY THE VALUE OF NATURAL ASSETS
- DEVELOP STRATEGIES FOR THE EFFECTIVE MANAGEMENT BASED ON THIS UNDERSTANDING





#### Source to Sea - Outputs

- CONDITION ASSESSMENT DASHBOARD
- **RISK IDENTIFICATION**
- CO-BENEFITS VALUATION
- STORMWATER MODELLING
- MODEL INTEGRATION
- ROADMAP





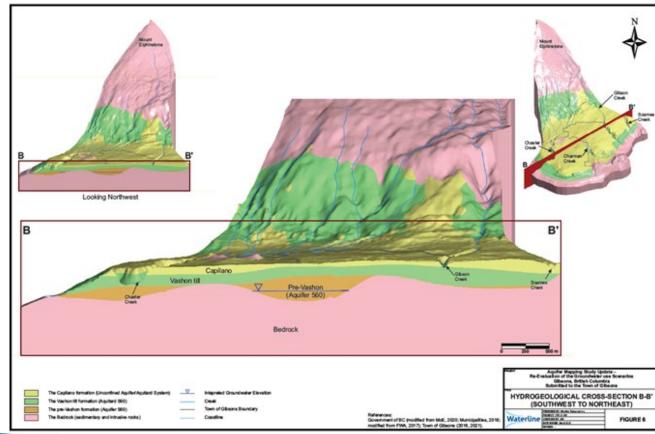
## Source to Sea – Watershed Stormwater Modelling

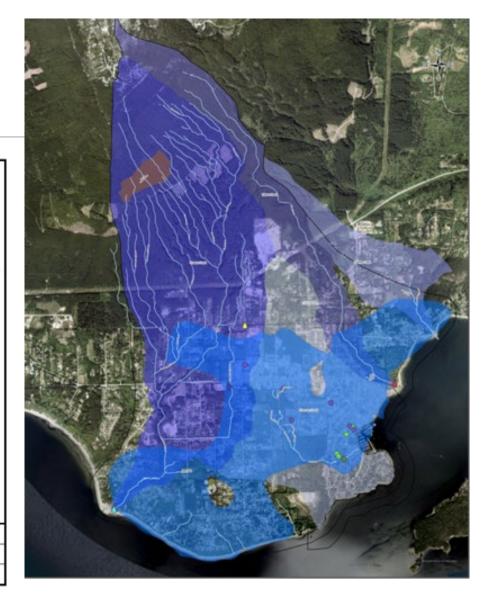
Management Option / Scenario	Description	Charman	Chaster	Gibson	Soames	Elsewhere
Forest Management						
1. Enhance/restore forest	Enhance/restore the forest in one location					Х
2. Decrease forest	Decrease forested area in four locations		х	Х		
Riparian Management						
3. Increase riparian area	Increase riparian area in two locations	Х				Х
Wetland Restoration						
4. Increase wetland area	Increase wetland area in four locations	Х				
5. New wetland	Establish new wetland in one location		Х			
Climate Change						
6. ISMP 2018 Design Storm	Assume design storm from ISMP 2018 (24hr precipitation; 1:10yr storm; median climate projection for precipitation under RCP 8.5 by Urban	x	х	х	х	
	Systems estimated using the IDF-CC tool created by the University of Western Ontario)					



Ē

## Aquifer 560







#### **Aquifer Protection**

- MONITORING WELLS
- PRECIPITATION AND TEMPERATURE STATIONS
- FLOW ACCRETION STUDY (INFILTRATION STUDY)
- UPDATE AQUIFER POLICIES
- WATERSHED MANAGEMENT AREA PLAN





Ę

### Climate Adaptation Through Natural Assets Project

