

A Proposed Provincial Cumulative Effects Assessment and Monitoring Project for the Howe Sound Area

Howe Sound Community Forum Meeting October 17, 2014

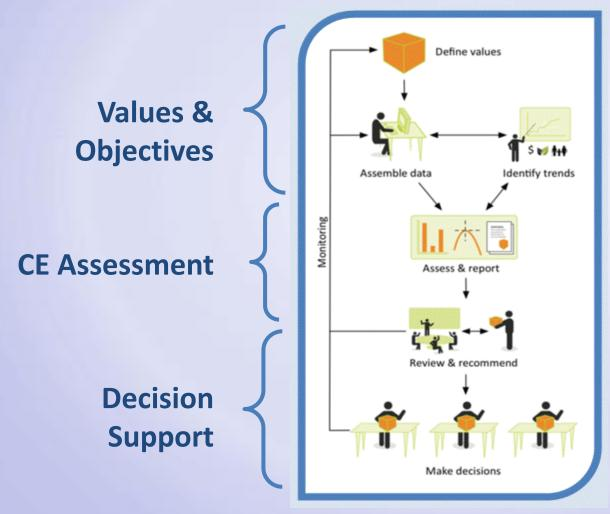
Jeff Juthans, Land & Resource Specialist, South Coast Region Scott Barrett, Manager, Resource Management, South Coast Region, Steve Kachanoski, Marine Resource Specialist, Resource Management Objectives Branch

Ministry of Forests, Lands, and Natural Resource Operations

Presentation Outline

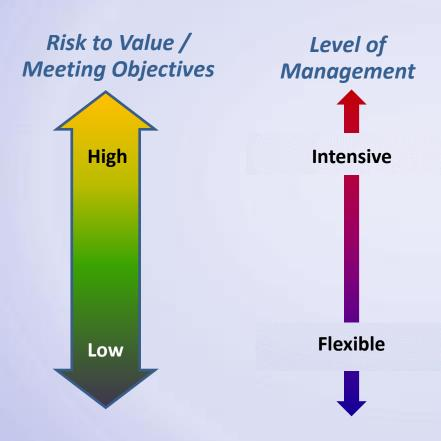
- 1) Backgrounder on Prov. Cumulative Effects (CE) Framework
- 2) Overview of Proposed Howe Sound CE Project
- 3) Proposed Next Steps
- 4) Questions and Answers

CE Backgrounder CE Assessment & Monitoring



- Informs future management and planning efforts
- Informs decision-makers and other interested parties

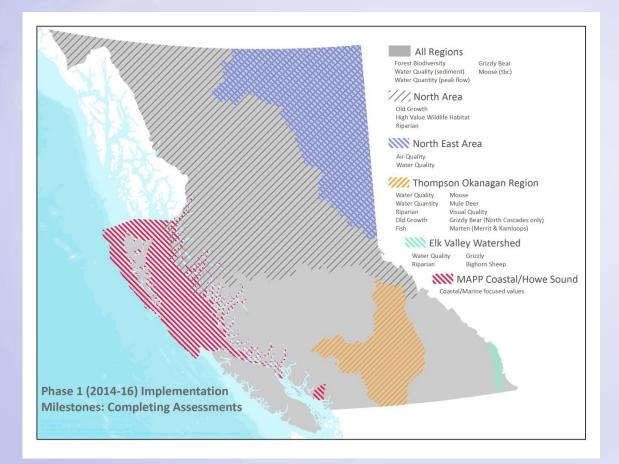
CE Backgrounder Linkage to Future Management



Possible Management Actions

- New strategic direction
 - new or revised objectives
 - new strategic planning efforts
- Required permit conditions
 - mitigation plan
- Best management practices

CE Backgrounder CE Implementation in BC



- Phased implementation
- Building a "values foundation" (all regions)
- Completing in-progress assessments (broad scale)
- Incorporating into Provincial decisionmaking processes

CE Backgrounder Initial Value Component Implementation

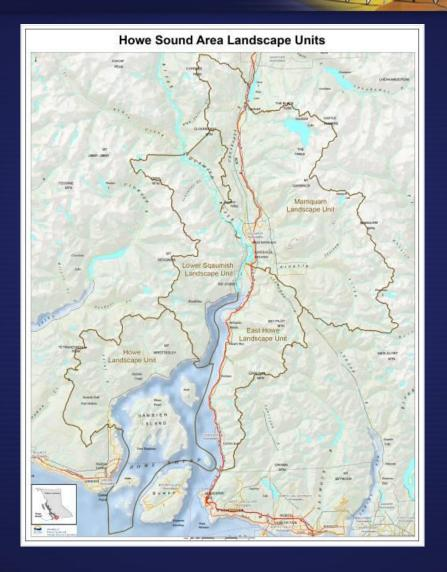
Criteria for Selection

- Existing Objectives (Legal & Policy)
- □ Support for Aboriginal/Treaty Right
- Coarse filter/represents nested values
- □ Can be spatially mapped
- Available data

Value Components for Monitoring

- Forest Biodiversity (seral stage condition and old growth objectives)
- Aquatic Ecosystems (watershed condition/risk and riparian objectives)
- Water (low flow/in-stream flow needs and water quality)
- Air Quality
- Priority Fish and Wildlife Species (Grizzly, Moose, Deer)
- Marine values
- Other sub-regionally specific values

Howe Sound CE Project Proposal Proposed Project Area



Howe Sound CE Project Proposal CE Value Components for Project

Proposed Value Components for Project

- Aquatic Ecosystems-watershed condition (terrestrial fish habitat)
- *Forest Ecosystems- old growth (OGMAs)*
- * Forest Ecosystems- biodiversity (seral stage)
- Priority Wildlife- Grizzly Bear (habitat)
- Priority Wildlife- Marbled Murrelet (habitat)
- Priority Wildlife- Elk (habitat)
- Water Quality- watershed (water quality)
- Air Quality
- Visual Quality- Forest VQOs
- Estuaries (habitat quantity/quality)
- Herring (herring spawn distribution)
- Watershed Condition (freshwater run-off)
- Water Quality (marine water quality)

General Value Themes from HSCF

- Ecosystem health
- Biological diversity & abundance
- Environmental restoration
- Environmental sensitive areas
- Water Quality
- Air Quality

2015

2016

- Visual Quality (natural beauty)
- Recreation
- Quality of life for local communities
- Diverse and balanced sustainable economic development

- Aquatic Ecosystems-Watershed Condition (freshwater fish habitat)
 - Road Density
 - Riparian Integrity
 - Stream Crossing Density
 - Peak Flow Index

• Water Quality- Watershed

- Surface erosion
- Land cover metrics
- Direct connections to surface water







- Forest Biodiversity (old growth objectives)
 - Proportion of forested land-base that is old growth
 - Spatial distribution of old growth forest by watershed, landscape unit etc.



- Forest Biodiversity (seral stage distribution)
 - Distribution of forest stands at different ages
 - Measure against objectives in Biodiversity Guidebook



• Grizzly Bear Habitat

- Road density
- Seral stage distribution
- Forage habitat
- Marbled Murrelet Habitat
 - Old growth forest patch of minimum size & elevation
 - Access to marine forage fish
- Elk Habitat
 - Overwintering areas (snow interception)
 - Forage habitat
 - Habitat connectivity







• Air Quality (TBD)

- Likely proxies for key air quality objectives including:
 - Fine and coarse particulate matter
 - Ozone
 - Sulphur dioxide
 - Nitrogen dioxide
 - Carbon monoxide
- Visual Quality- (TBD)
 - Based on Forest Visual Quality Objectives
 - Specific classes are set as an objective ranging from preservation to maximum modification





• Estuaries (habitat quantity & quality)

- Area of functioning habitat
- Species abundance and biodiversity
- Key habitat for many ecological values

• Herring (herring spawn distribution)

- Area of spawning habitat
- Key species in the marine food chain.





- Watershed Condition (freshwater run-off)
 - Quantity and quality of freshwater inputs
 - Sensitive to upland activities.
 - Good data availability

• Water Quality (marine water quality)

- Foreshore and upland development
- Fecal coliform is a common measure





Howe Sound CE Project Proposal
Possible Collaboration/Partnerships

Collaboration Opportunities

- Value component selection
- Monitoring and data sharing
- Funding contributions for CE implementation
- Linkage to research activities
- Linkage to other possible initiatives







Howe Sound CE Project Proposal Benefits of Proposed Project

- More focus on the Howe Sound area and associated key ecological value components
- CE assessment can begin in 2015/2016
- Includes some marine value components
- Provides opportunity for engagement with local governments on area of shared interest



Howe Sound CE Project Proposal General Comments

- CE monitoring & assessment is foundational to responsible economic development and environmental sustainability
- Responsible economic development and environmental stewardship are shared responsibilities
- The Province is offering to modify its CE implementation approach to try and address interests expressed by HSCF







- Is there general support from the Howe Sound Community Forum for the province to initiate a Cumulative Effects assessment specific to the Howe Sound area in 2015?
- The province will follow-up with local First Nations on a government-to-government basis to discuss this proposed cumulative effects project
- If there is general support, the province will continue with project scoping activities with First Nations and other governments to explore collaboration opportunities



Contact Information



Cumulative Effects Framework

Assessing and Managing Cumulative Effects in British Columbia

Jeff Juthans, Regional Contact, Land and Resource Specialist

E-mail:Jeff.Juthans@gov.bc.caTel:(604) 586-4287Ministry of Forests, Lands and Natural Resource Operations